An objective approach to select soil CO_2 concentration measurement depths when using the gradient method to measure soil respiration

Edward Ayres¹, Natchaya Pingintha-Durden¹, Jim Tang², Andy Fox¹, Rommel Zulueta¹ ¹National Ecological Observatory Network, Boulder, CO; ²The Ecosystem Center, Marine Biological Laboratory, Woods Hole, MA

Introduction

The gradient method has been increasingly used to calculate soil CO_2 fluxes based on measurements of the soil CO_2 concentration profile and soil CO_2 diffusivity rates. Soil CO_2 concentration measurement depths should be chosen to meet the assumptions of the gradient method and remain within the sensors' measurement range, but at most sites relevant information is not available, which makes selecting depths challenging. Here, we present the approach used by the National Ecological Observatory Network (NEON) to select three site-specific measurement depths at locations throughout the US.

The approach was designed to fulfil four requirements of the gradient method:

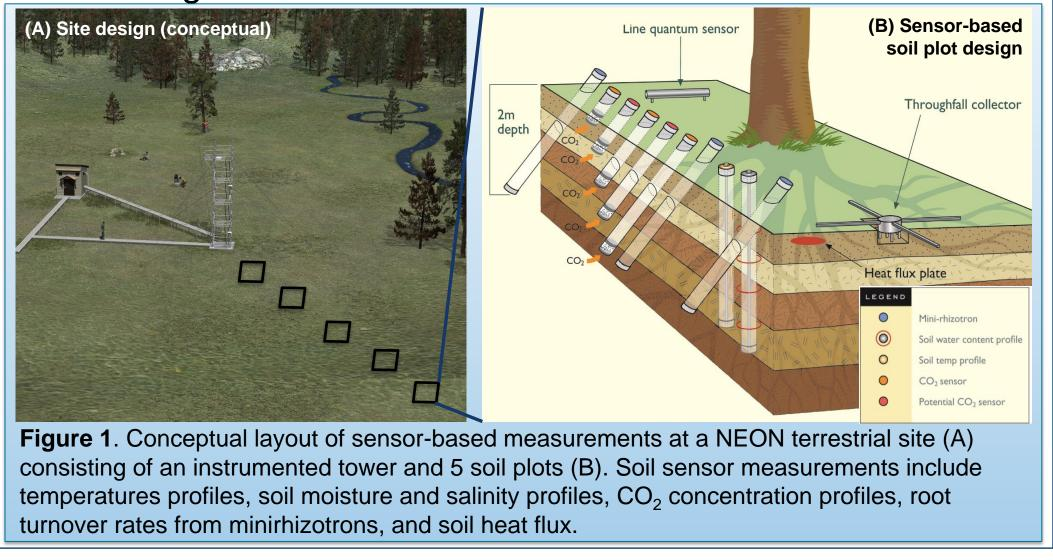
- 1) the shallowest depth should be close to the soil surface so that the entire soil-atmosphere CO₂ flux can be determined:
- 2) the depths should correspond to CO_2 concentrations that do not exceed the sensors' range (Vaisala GMP343: 0-20,000 ppm range);
- 3) that CO_2 production rates are similar between any two measurement depths; and
- 4) the depths maximize the extent of the soil CO_2 profile, since this allows CO₂ production rates at different depths to be determined over a larger range of depths.

The approach requires modeling soil CO₂ concentration profiles (Box 1) and CO_2 production profiles (Box 2), as well as measuring soil horizon depths (Box 3). This information was then used in the measurement depth selection criteria (Box 4).

What is NEON?

NEON is a 30-year National Science Foundation-funded facility for understanding and forecasting the impacts of climate change, land use change, and invasive species on aspects of continental-scale ecology such as biodiversity, biogeochemistry, infectious diseases, and ecohydrology. NEON will measure a wide range of properties at 60 terrestrial and 36 aquatic sites throughout the US using in situ sensors, sample collection/lab analysis, and remote sensing, and all data will be made freely available.

The Observatory is currently under construction and will be fully operational by 2017, however, limited data collection and release began in 2013.

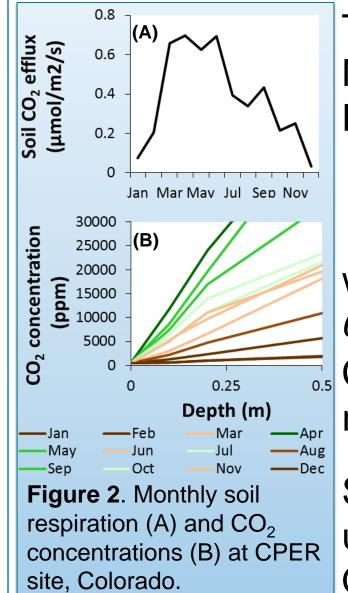


Acknowledgements: We are grateful for support from USDA NRCS (Natural Resource Conservation Service) for soil profile descriptions and lab analyses. **Contact Information:** <u>eavres@neoninc.org</u>





Box 1: Modeled soil CO₂ concentration profile



The CO₂ concentration at 0.1, 0.2 and 0.5 m at each NEON site was calculated for each month using Fick's law:

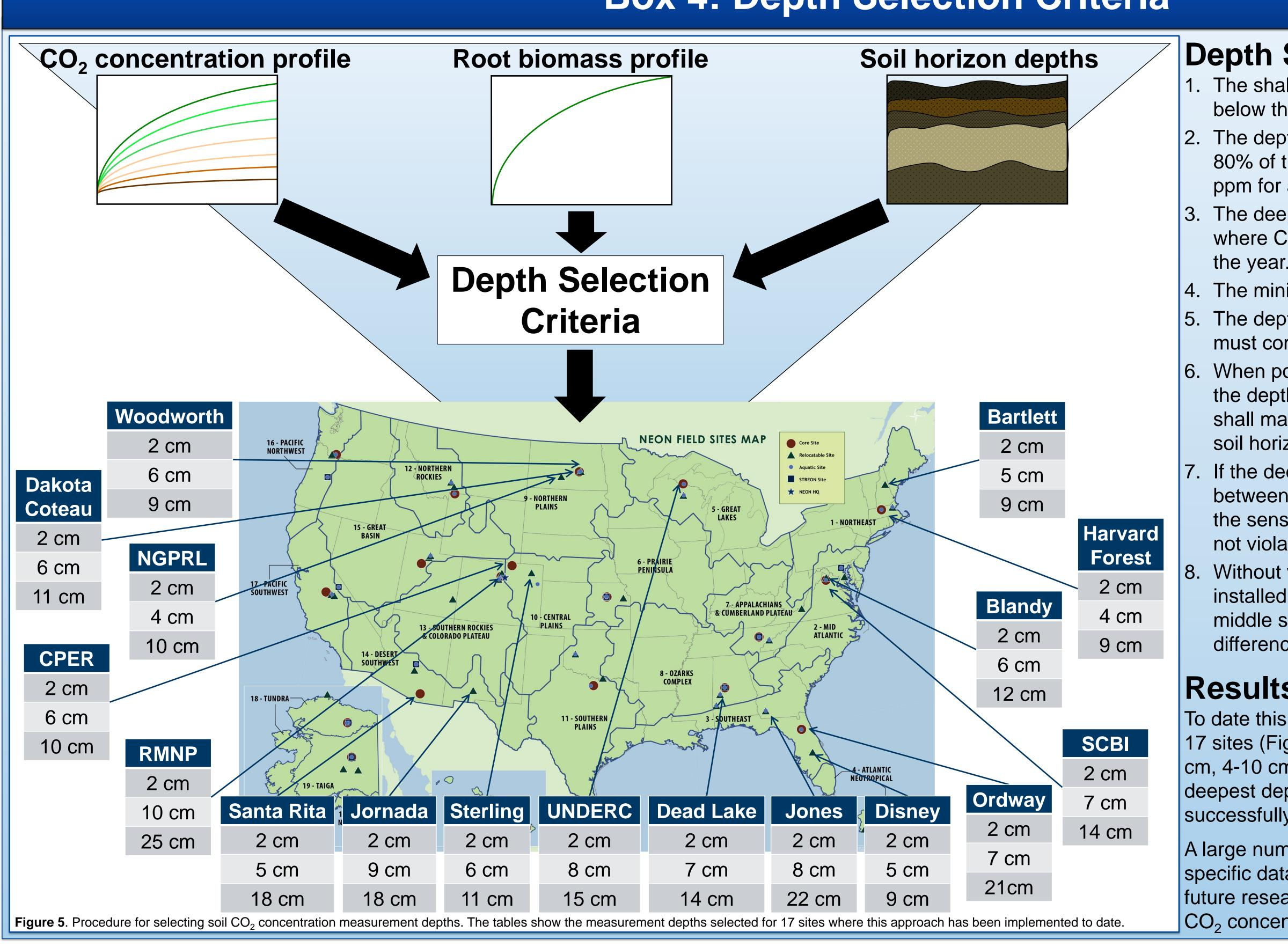
$$C_z = \frac{C_{flux} \times z}{D} + C_0$$

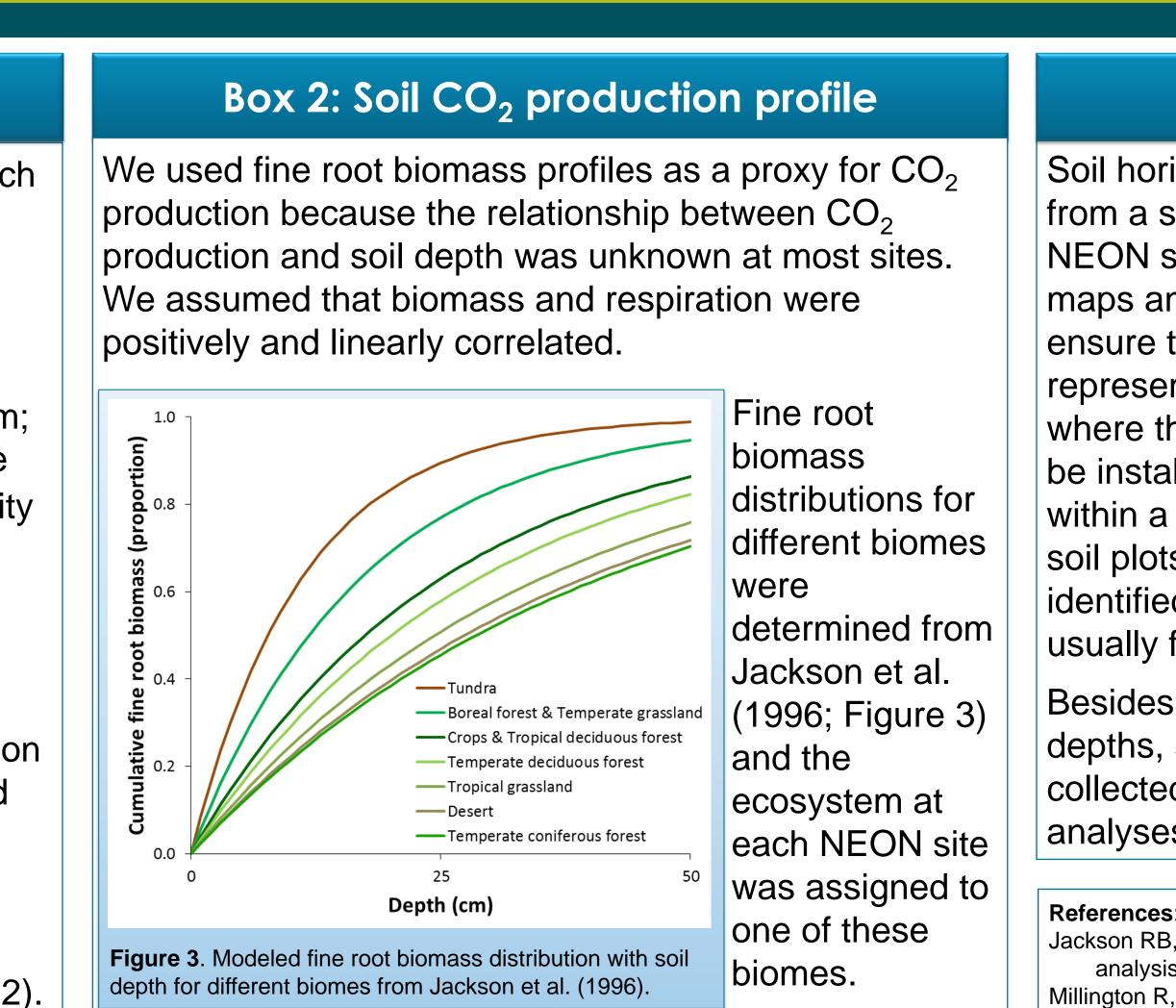
where, C_z and C_0 is CO₂ concentration at z and 0 m; C_{flux} is mean monthly soil respiration rate from the Community Land Model; and D is soil CO₂ diffusivity

Site-specific inputs required to calculate D using the Millington-Quirk model (Millington and Quirk 1961) were soil bulk density, elevation, and

mean monthly soil moisture and temperature. Bulk density and elevation were measured at a soil pit excavated at each NEON site (Box 3), and soil moisture and temperature data were collected from the nearest USDA NRCS Soil Climate Analysis Network site.

The monthly CO₂ concentration profile was constructed by linearly interpolating between concentrations at 0, 0.1, 0.2, and 0.5 m (Figure 2).





Box 4: Depth Selection Criteria



Box 3: Soil horizon depths

Soil horizon depths were identified from a single soil pit dug at each NEON site (Figure 4). NRCS soil maps and site visits were used to ensure the soil pit location was representative of the soil plots where the soil CO₂ sensors would be installed. The pit was usually within a few hundred meters of the soil plots. Soil horizons were identified by a local soil scientist, usually from NRCS.

Besides measuring soil horizon depths, soil samples were also collected from each horizon for lab Figure 4. Soil horizons identified at a analyses and archiving.



soil pit excavated at the Disney Wilderness Preserve, Florida.

Jackson RB, Canadell J, Ehleringer JR, Mooney HA, Sala OE, Schulze ED. 1996. A global analysis of root distributions for terrestrial biomes. Oecologia 108:389-411. Millington R, Quirk JP. 1961. Permeability of porous solids. Trans. Faraday Soc. 57:1200-1207.

Depth Selection Criteria

1. The shallowest soil CO_2 sensor shall be installed at 2 cm below the soil surface.

The depth of the second shallowest sensor must not exceed 80% of the depth where the CO_2 concentrations are >20,000 ppm for any month of the year.

The deepest sensor must not exceed 100% of the depth where CO_2 concentrations are >20,000 ppm for any month of

The minimum vertical distance between sensors is 2 cm.

5. The depth increment between two neighboring CO_2 sensors must correspond to a change in root biomass of $\leq 25\%$.

6. When possible, and without violating the requirements above, the depth of each soil CO₂ concentration sensor below 2 cm shall match the depth of the interface between the next two soil horizons.

7. If the deepest CO_2 sensor cannot be installed at an interface between soil horizons (e.g., because the horizon is too thick) the sensor shall be installed at the deepest depth that does not violate any of the requirements above.

Without violating the requirements above, if 3 sensors are installed within, or at the interfaces of, a single soil horizon the middle sensor shall be installed at a depth that minimizes the difference in root biomass between the sensors.

Results and Discussion

To date this depth selection approach has been implemented at 17 sites (Figure 5), and resulted in CO_2 measurement depths of 2 cm, 4-10 cm, and 9-25 cm for the shallowest, middle, and deepest depths, respectively. This is similar to depths used successfully by other researchers using the gradient method.

A large number of assumptions were made to generate the sitespecific data needed for the depth selection criteria. As a result, future research will involve validating this approach once the soil CO_2 concentration sensors have been installed at NEON sites.