

Controlled Traffic Farming: The Effects on Soil Physical and Hydraulic Properties in the Canadian Prairies

K. Guenette^{*1}, G.Hernandez Ramirez¹, P. Gamache²

¹ Department of Renewable Resources, University of Alberta, Edmonton, Alberta. ² Controlled Traffic Farming Alberta (CTFA), Edmonton, Alberta. Contact E-mail Address: kguenett@ualberta.ca



INTRODUCTION


The use of poor land management systems has lead to the degradation of soil structure. In intensive agricultural systems, excessive tillage and compaction associated with conventional farming or Random Traffic Farming (RTF) have had a profound reduction in soil structure and quality (Strudley et al., 2008). The use of Controlled Traffic Farming (CTF) as a management system can potentially aid in the recovery of soil quality and reduce the harmful effects of soil compaction (McHugh et al., 2008).

MATERIALS & METHODS

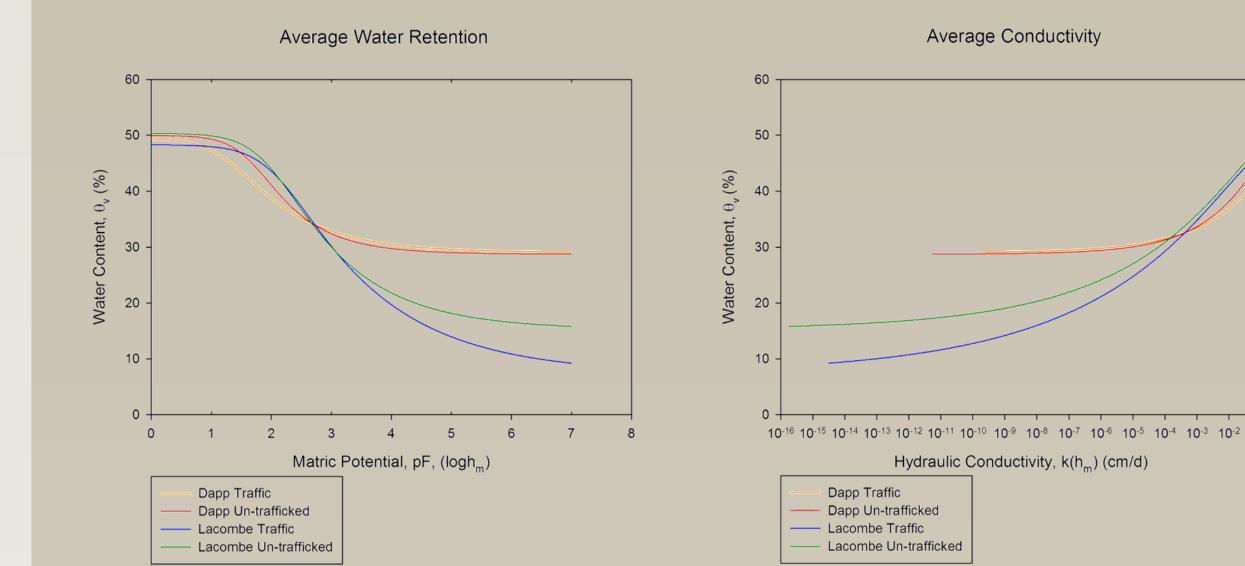
In 2014, soil samples taken randomly within:

- Tracks of **RTF** check strip locations.
- Un-trafficked **CTF** area adjacent to check strip.

Soil physical and hydraulic properties can be accurately measured from undisturbed soil core samples by tensiometers in a UMS HYPROP unit (Peters et al., 2008; Schelle et al., 2013).



PRELIMINARY RESULTS (continued)



What is controlled traffic farming?

• Movement of in-field equipment is confined to tramlines.

• Tramlines are permanent tracks inside the field boundary that the equipment utilize for every stage of farming.

• Tramline spacing is based on uniform implement width.

• All implement sizes should be equivalent or multiples of the uniform size. • Spatial compaction can be reduced from 40%-70% compared to conventional farming (Tullberg, 2000; Tullberg et al., 2007).

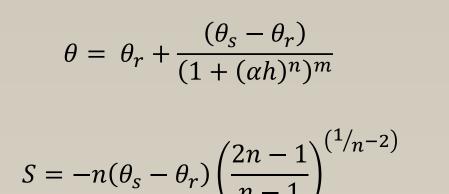
<u>BENEFITS</u>

- **R**eduction of cumulative field compaction.
- Increases in macroporosity and mesoporosity.
- Increase in infiltration.
- Increase in soil water use efficiencies.
- **R**equires matching implement widths.

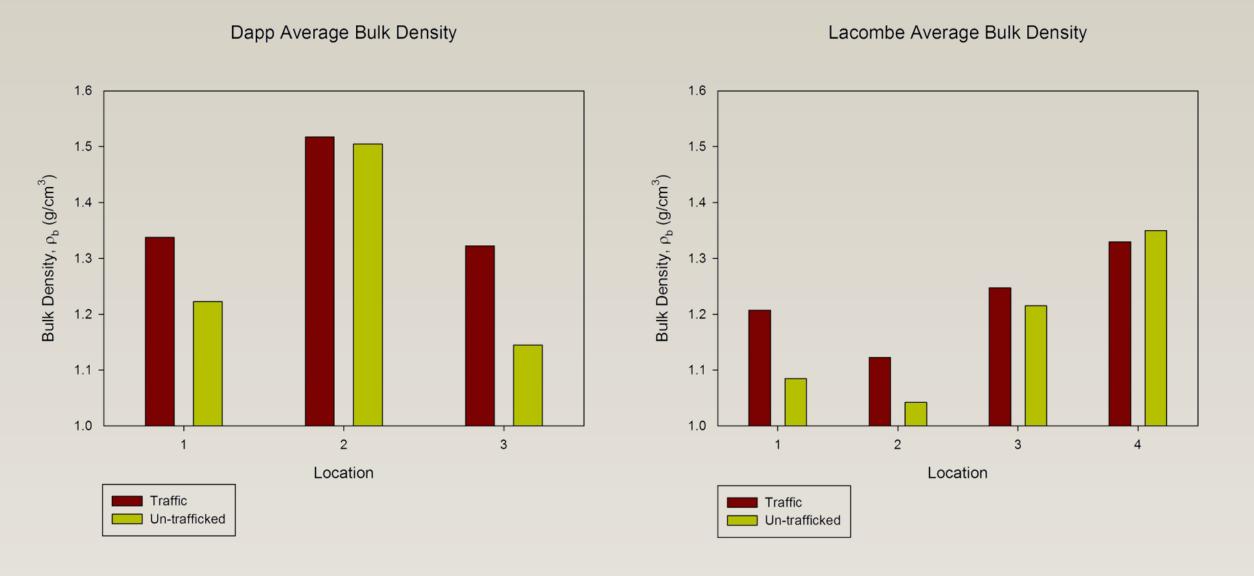
OBSTACLES

- Tramlines susceptible to rutting.
- Continual residue management needed.
- Soil amelioration takes many years.

- Uses simple evaporation method.
- Matric potential measured at 1.75 and 3.75 cm heights.
- Measurement range of pF 0.0-3.0 (Schindler et al., 2010a).
- Van Genuchten model fitted water retention curve (van Genuchten, 1980).
- S-Index used to observe change in soil quality (Dexter, 2003).



PRELIMINARY RESULTS



Un-trafficked areas increased in van Genuchten modelled saturated water content (θ_s) and residual water content (θ_r):

- Dapp $\Delta \theta_s = 0.6$ % and $\Delta \theta_r = 0.2$ %.
- Lacombe $\Delta \theta_s = 2.1\%$ and $\Delta \theta_r = 8.0\%$.

SUMMARY

The confinement of traffic to tramlines has had a positive impact on soil properties within the un-trafficked areas, which is in agreement with McHugh et al. (2008).

• Un-trafficked soil quality improvements:

- Verification of two independent indicators: correlations between the decreases in bulk density and increases in macroporosity in both Dapp $(\rho = -0.624^{***})$ and Lacombe $(\rho = -0.623^{***})$.
 - Correlations between the increases of both S Index and mesoporosity (30 µm to 4.5 µm) in both Dapp ($\rho = 0.781^{***}$) and Lacombe ($\rho = 0.827^{***}$).
- Soil changes are a function of landscape:
 - Amelioration occurred in all locations at Dapp.
 - Significant improvements found in locations 1 & 2 but not at locations 3 & 4 in Lacombe.

- Determine how soil physical and hydraulic properties change in trafficked and un-trafficked areas.
- Quantify how soil quality changes as a function of CTF implementation.

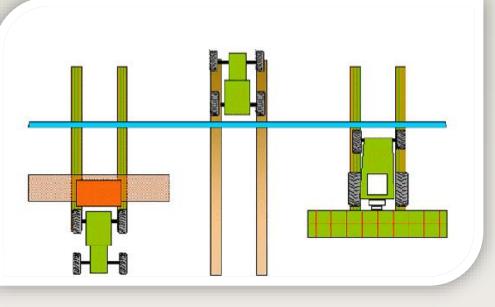


Figure 1

Figure 1. Controlled Traffic Farming Europe. Unilever R&D Colworth Controlled Traff Farming Project [Online Image]. Retrieved October 28, 2015 from ttp://www.controlledtrafficfarming.com/Info/CTF-At-Colworth.aspx#2006

SITE INFORMATION

OBJECTIVES

Figure 2

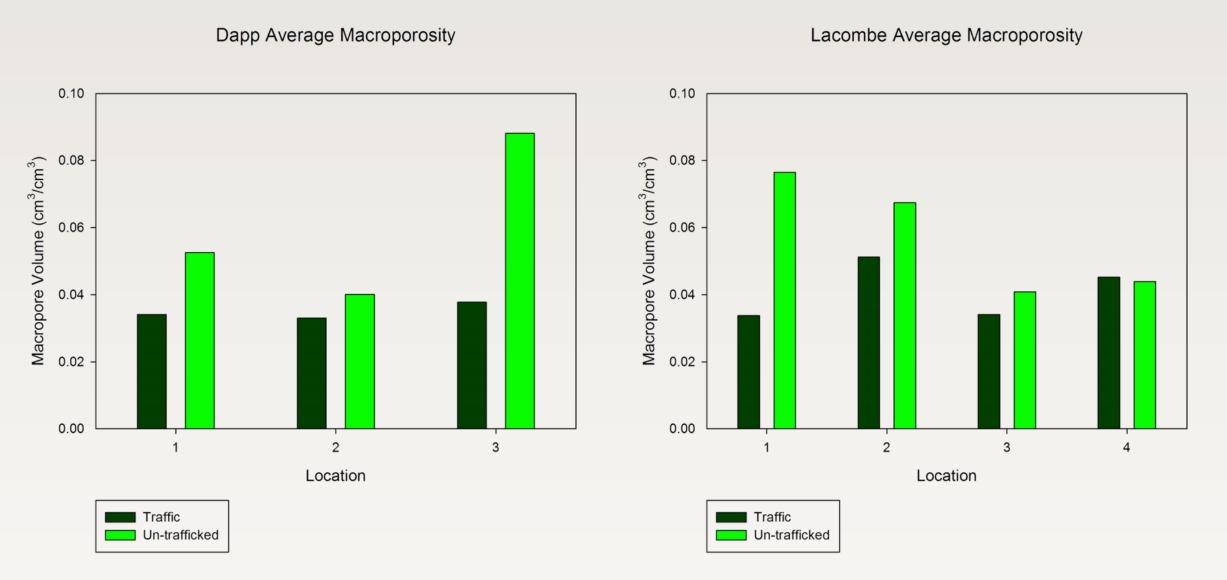
• Soil samples taken from two farm sites at Dapp and Lacombe, Alberta.

Dapp:

- Dark Grey Luvisol with sandy clay loam texture.
- Undulating low relief.
- **CTF** employed for **5** years.
- 4 **RTF** check strips within site.
- 48 soil core samples taken at depths of 5-10cm, 15-20cm and 25-30cm.

Un-trafficked density decreased in Dapp (p=0.004) and Lacombe (p=0.024):

- Dapp average $\Delta \rho_{\rm b} = 0.115$ g/cm³.
- Lacombe locations 1 & 2 average $\Delta \rho_{\rm b} = 0.101$ g/cm³.

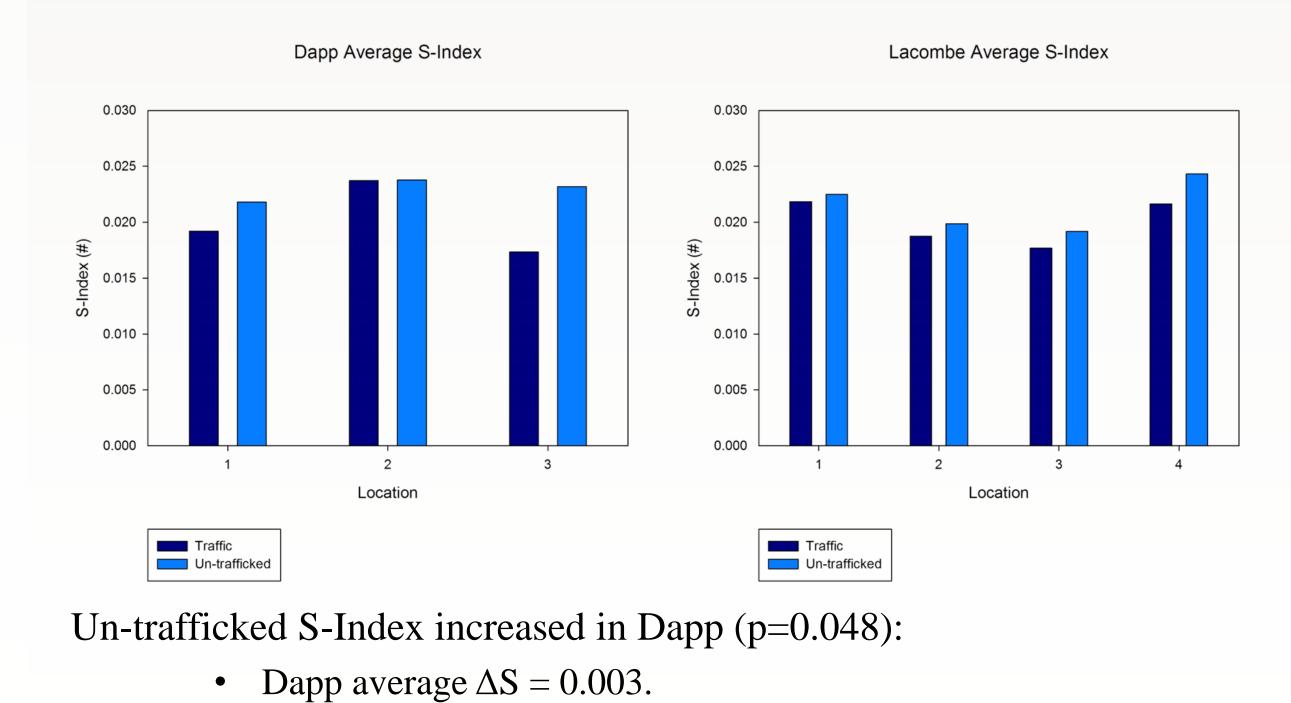


Un-trafficked macroporosity (> 30 μ m) increased in Dapp (p=0.003) and Lacombe (p=0.017):

• Dapp average $\Delta \Phi = 0.025 \text{ cm}^3/\text{cm}^3$.

• Lacombe average $\Delta S = 0.001$.

• Lacombe locations 1 & 2 average $\Delta \Phi = 0.030 \text{ cm}^3/\text{cm}^3$.



• Significant changes in Lacombe based on soil sub-groups: 1 & 2 =Eluviated Black Chernozem. • 3 & 4 =Orthic Black Chernozen. • Soil quality improvement more noticeable in uniform (flat) landscapes.

ONGOING RESEARCH

Modelling study on spatial heterogeneity of soil properties:

- Cyclic gridded sampling of plots.
- Geostatistical analysis on physical, hydraulic and fertility properties.
- Use of HYPROP and WP4 coupled with laboratory extractions.
- Incorporation of LiDAR elevation analysis.
- Aid in delineation of management zones.
- Soil pot study on alterations in density and moisture content:
 - Crop response analysis on faba beans (*Vicia faba*).
 - Use of randomized complete block design with replicates.
 - Green house experiment with field simulated conditions.

• Aid in determination to seed or not seed tramlines.

ACKNOWLEGMENTS

Much appreciation goes out to the funding agencies that have generously allowed this research to take place: Alberta Crop Industry Fund, the Alberta Canola Producers Commission and the University of Alberta. Many thanks are extended to the invaluable individuals who aided in this project: Dr. Guillermo Hernandez Ramirez, Peter Gamache, James Jackson, Craig Shaw, Lewis Fausak, Jennifer Martin and Logan Purdy.

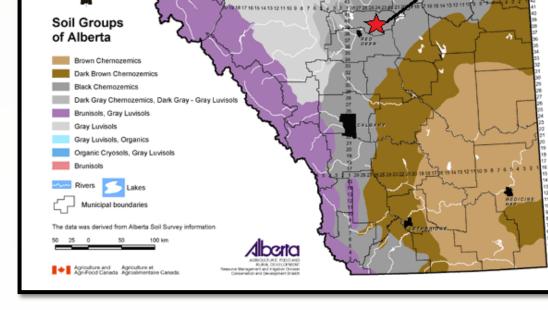


Figure 2. Alberta Agriculture and Forestry. Agricultural Land Resource Atlas of Alberta-Soil Groups of Alberta [Online Image]. Retrieved October 30, 2015 from http://www1.agric.gov.ab.ca/\$department/deptdocs.nsf/all/agdex10307

Lacombe: Black Chernozem with sandy loam texture. Undulating high relief. • **CTF** used for **5** years. • 4 **RTF** check strips within site. • 36 soil core samples taken at depths of 5-10cm and 15-20cm.

- REFERENCES
- Dexter, A.R. 2003. Soil physical quality Part I. Theory, effects of soil texture, density, and organic matter, and effects on root growth. *Elsevier*: Geoderma, **120**, 201-214.
- McHugh, A.D., Tullberg, J.N., Freebairn, D.M. 2008. Controlled traffic farming restores soil structure. *Elsevier: Soil & Tillage Research*, **104**, 164-172.
- Peters, A. & Durner, W. 2008. Simplified evaporation method for determining soil hydraulic properties. *Journal of Hydrology*, **356**, 147–162.
- Schelle, H., Heise, L., Janicke, K., Durner, W. 2013. Water retention characteristics of soils over the whole moisture range: a comparison of laboratory methods. European Journal of Soil Science, 64, 814-821.
- Schindler, U., von Unold, G., Durner, W. & M⁻uller, L. 2010a. Evaporation method for measuring unsaturated hydraulic properties of soils: extending the range. Soil Science Society of America Journal, 74, 1071–1083.
- Strudley, M.W., Green, T.R., Ascough, J.C.II. 2008. Tillage effects on soil hydraulic properties in space and time: State of the science. Elsevier: Soil & Tillage Research, **99**, 4-48.
- Tullberg, J.N. 2000. Traffic effects on tillage draught. Elsevier: *Journal of Agricultural Engineering Research*, **75**, 375-382.
- Tullberg, J.N., Yule, D.F., McGarry, D. 2007. Controlled traffic farming: From research to adoption in Australia. Elsevier: Soil & Tillage Research, 97, 272-281.
- van Genuchten, M.T., 1980. A closed-form equation for predicting the hydraulic conductivity of unsaturated soils. *Soil Science Society of America* Journal, 44, 892–898.

RESEARCH POSTER PRESENTATION DESIGN © 20⁴ www.PosterPresentations.com