Determination of Fire Impacts on Vegetative Communities of the Upper Sonoran Desert Using **Terrestrial Ecological Unit Inventory Data SDA** K. K. Meier¹, M. A. Casillas¹, W. A. Robbie², and D. L. Setaro¹





Introduction

Fire frequency in this upper subdivision of the Sonoran Desert has increased significantly since 1955, correlating both to population growth and winter precipitation trends (Alford et al., 2005). Historically, the effects of fire as a disturbance agent in desert systems has been minimal due to low fuel loads that would not be capable of sustaining fire on a landscape (McLaughlin and Bowers, 1982; Brooks and Pyke, 2001; Engel and Abella, 2011). Anthropogenic augmentation of the desert communities has resulted in increased fire frequencies. Introduced exotic annuals have increased the canopy of fine flashy fuels in desert systems facilitating the spread of fire across the landscape (Brooks and Pyke, 2001). Native vegetation of the upland Sonoran desert is a diverse mixture of cacti and desert shrubs, most notably Saguaro cactus (Carnegiea gigantean), trees like yellow and blue palo verde (Parkinsonia microphylla, and Parkinsonia florida), common desert shrubs include triangle bursage (Ambrosia deltoidea), jojoba (Simmondsia chinensis), creosotebush (Larrea tridentate), wolfberry (Lycium berlandieri), brittlebush (Encelia farinose). The Native vegetation evolved without frequent fire and thus often times lack fire-adapted characteristics to survive a high intensity fire regime (Esque et al., 2004). A third of the Tonto National Forest, approximately 750,000 acres, is comprised of the upland subdivision of the Sonoran Desert. Of that area roughly 470,000 acres has burned in the Tonto National Forest since 1970. While successional response to fire is well documented in most grass, woodland, and forested systems there are still questions remaining about the nature of vegetative response to fire in arid landscapes. Determining the indicators for long term departure in the Sonoran desert system could help land managers anticipate whether or not management intervention is needed to prevent long term departures across the desert landscape.

The USDA Forest Service, Southwestern Region, Terrestrial Ecological Unit Inventory was initiated on the Tonto National Forest in the 1980 and continues to present day. Data collection is based on an integrated approach where ecological components (climate, soils, geology, geomorphology and vegetation) are described collectively and simultaneously at a location where the ecological type is stable, functioning, and diverse (USDA Forest Service, 1986). The data collection process results in data on vegetation communities' species composition and abundance in addition to surface cover and soil pedon characteristics. Due to the ongoing nature of the survey the result is a sweet of data pre and post fire over a diverse assemblage of map units in the Sonoran Desert.

Objectives

- Establish trends for post fire vegetative recovery in the Upland Subdivision of the Sonoran Desert.
- Provide metrics for land managers to utilize when determining restoration strategies and timelines for recovery.

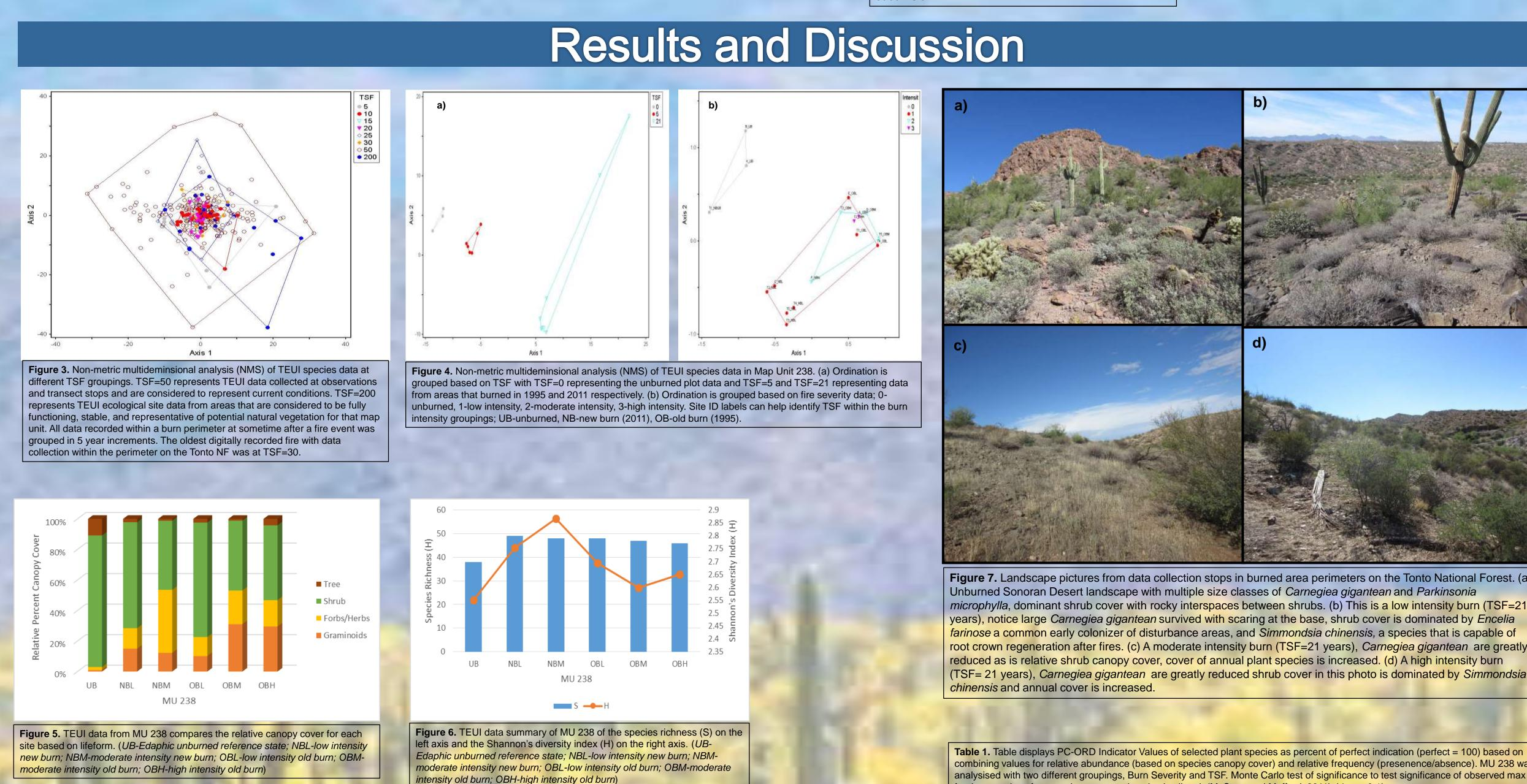
Conclusions

The rate of recovery for Sonoran Desert plant communities is a much slower process for areas that had moderate to high burn severity. Previous studies have modeled Sonoran desert plant community recovery on TSF gradients that suggest canopy cover recovery within 28yrs (Alford et al., 2005). However, our analysis suggests that while canopy cover might have improved species richness and diversity is altered due to the decrease in common native cactus and tree species and an increase in annual forb and graminoid canopy cover. Based on our data we have concluded that from 25-35 years there is a shift in state toward a more representative vegetative community but not a complete recovery.

Sonoran Desert soils are often susceptible to erosion, evidence of increased rill, gully, and sheet erosion is often noted as a visual observation in previously burned areas. Many cactus species, especially Carnegiea gigantean, require a stable rooting environment, the increased erosion due to disturbance could easily be associated with reduced return of cactus species in our study area. It is reasonable to suggest that in areas that have experienced moderate severity burn disturbance land managers should consider limiting intrusions into the burned area in order to avoid exacerbating stability issues. In areas with extensive moderate to high burn severity the loss of viable seed sources for native species might require management intervention to reintroduce species like Carnegiea gigantean.

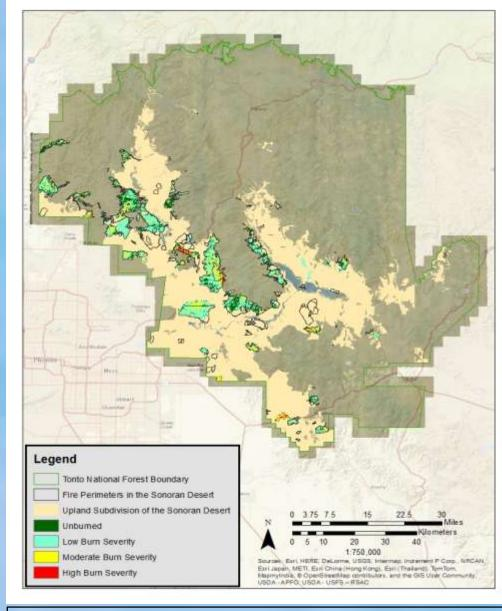
(1) Terrestrial Ecological Unit Inventory, USDA Forest Service- Southwestern Region, Phoenix, AZ, (2) Terrestrial Ecological Unit Inventory, USDA Forest Service- Southwestern Region, Albuquerque, NM

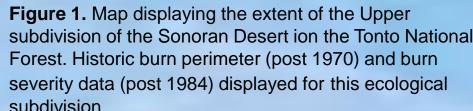
A digital polygon layer was obtained from the Tonto National Forest's digital database, it included all mapped fire perimeters for fires post 1970. In addition to this data we obtained raster data on burn severity for fires recorded post 1984 (MTBS data, 2015). The Terrestrial Ecological Unit Inventory began on the Tonto National Forest in the 1980s. Field data from the upper Sonoran Desert was identified and compared to fire data to determine if site data could reflect impacts of recent fire history. Analysis was conducted by map unit and only for those units that had data in pre and post fire landscapes. In some instances older data was not used in analysis of species diversity due to changing data collection protocol. Sample sites consist of tenth acre circular plots, a complete species list with canopy cover values are measured in addition to a full taxonomic soil description. Vegetative species richness and Shannon's diversity index (based on canopy cover) was summarized with pc-ord software version 6.19 (McCune and Mefford, 2011). To determine whether specific species distinguished community state change we looked at TSF (time since fire) and burn intensity category using indicator species analysis and Monte Carlo randomizations to assess significance at P=0.1 (McCune and Mefford, 2011). To determine if community composition was recovering we conducted non-metric multideminsional scaling (NMS, with Sørensen distance) of plant communities in each map unit distinguished by TSF.



NMS ordination of plot data was conducted on 11 TEUI map units within the Sonoran Desert of the Tonto NF. When the data is lumped together and grouped based on TSF the larger grouping represents the unburned data (TSF=50 &TSF=200). Burned data clusters toward the center but as TSF increases the clusters expand, a possible indication that areas at TSF=25 and 30 are progressing to a state that is starting to resemble unburned data (Figure 3). Because of the diverse environmental habitat factors within the Tonto National Forest we then looked at individual map units. Map Unit 238 presented a unique opportunity because we had data from unburned areas in close proximity to two different burn areas of different TSF states. MU 238 is a schist hills unit with slopes ranging from 0-45%, elevation approximately 750m, mean annual precipitation at 36cm, major soil components are a complex of Lithic Ustic Haplargids and Ustic Haplargids. NMS ordination of MU 238 data showed distinct groupings based on TSF with the older (TSF=21yrs) burn data located farther away from the unburned and new burn (TSF=5yrs) (Figure 4a). This could possibly indicate that the area within this 1995 burn is not yet recovered to the unburned state. Looking at the MU 238 ordination based on burn severity groupings burned versus unburned is clearly different but there is less distinction between the burn severity groupings (Figure 4b). This could possibly be explained by the extent of the mapped burn severity. The older burn has a greater extent of moderate to high intensity burn while the newer burn is mostly low intensity with some moderate and no high intensity (Figure 2). The increased area of disturbance to a greater severity is evident by visiual signs of increased sheet erosion and benching along the slopes of the older burn area making the lack of stability a limiting factor for many cactus species (Figure 7). Species richness and Shannon's diversity index showed an increase from unburned plots (Figure 6), this is likely due to the increase in annual forbs and graminoids associated with the burn areas. Figure 5 looks at the breakdown of canopy cover based on lifeform relative to the site. Notice that shrub and tree canopy cover is reduced in favor of increased forb and graminoid cover in burn sites. Indicator species analysis in PC-ORD was conducted with the data grouped on burn severity in addition to TSF. None of the indicator values (IV) for MU 238 where significant at p < 0.1 for burn severity groupings but there is notable trends for decline in IV scores with increased burn severity for Carnegiea gigantean, Echinocereus engelmannii, Opuntia engelmannii, and Parkinsonia microphylla, native cactus and tree species with little fire adaptability (Table 1). When grouped based on TSF two notable IV scores that where significant where Bromus rubens (red brome) and exotic annual grass that increased as an indicator with increased TSF and Parkinsonia microphylla which decreased as an indicator with increased TSF (Table 1).

Methods








Table 1. Table displays PC-ORDcombining values for relative abuanalysised with two different groupfor the groupings from random per	ndance (based pings, Burn Se	d on species everity and	s canopy cove TSF. Monte Ca	r) and relati arlo test of s
Species	Indicato			
	MU			
	Burn Severity			
	Unburned	Low	Moderate	р
Bromus rubens	3	20	77	0.34
Carnegiea gigantean	53	47	0	0.59
Echinocereus engelmannii	86	7	0	0.39
Encelia farinose	43	41	16	1.00
Eriogonum fasciculatum	27	44	1	0.70
Opuntia engelmannii	95	5	0	0.70
Parkinsonia microphylla	94	5	2	0.20
Simmondsia chinensis	33	28	39	0.79

References

- Alford, E.J., J.H. Brock, and G.J. Gottfried. 2005. Effects of Fire on Sonoran Desert Plant Communities. p
- 451–454. In USDA Forest Service Proceedings RMRS Brooks, M.L., and D. a. Pyke. 2001. Invasive Plants and Fire in the Deserts of North America. Proc. Invasive
- Species Work. Role Fire Control Spread Invasive Species.: 1–14. Engel, E.C., and S.R. Abella. 2011. Vegetation recovery in a desert landscape after wildfires: Influences of
- community type, time since fire and contingency effects. J. Appl. Ecol. 48(6): 1401–1410. Esque, T.C., C.R. Schwalbe, D.F. Haines, and W.L. Halvorson. 2004. Saguaros under siege: Invasive species and fire. Desert Plants 20(1): 49–55.
- McCune, B. and M. J. Mefford. 2011. PC-ORD.Multivariate Analysis of Ecological Data. Version 6.19. MjM Software, Gleneden Beach, Oregon, U.S.A
- McLaughlin, S.P., and J.E. Bowers. 1982. Effects of Wildfire on A Sonoran Desert Plant Community. Ecology 63(1): 246-248
- Monitoring Trends in Burn Severity (MTBS). In Partnership between U.S. Geological Survey National Center for Earth Resources Observation and Science (EROS) and USDA Forest Service Remote Sensing Application Center (RSAC). (2015) retrieved from www.mtbs.gov USDA Forest Service. 1986. Terrestrial ecosystem survey handbook. USDA ForestService, Southwestern Region, Albuquerque, NM.

25

10

41

0.64

0.01

0.27