

Soil Landscapes of the United States (SOLUS) - Mapping Soil Parent Material Terms for Educators

Sharon W. Waltman¹, Philip Schoeneberger², Douglas A. Wysocki², James A. Thompson³, and Darrell G. Schulze⁴ ¹ USDA-NRCS, NSSC - Geospatial Research Unit, Morgantown, WV, ² USDA-NRCS, National Soil Survey Center (NSSC), Lincoln, NE, ³West Virginia University, Morgantown, WV, ⁴Purdue University, West Lafayette, IN

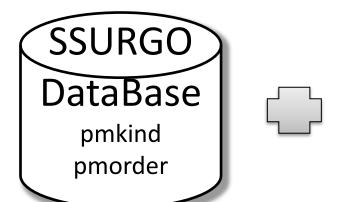
Method

- Organized USDA Soil Survey Geographic Database (SSURGO) parent material kind terms into five hierarchical tiers (called SOLUS PM tiers 1-5) to reduce complexity
- Linked five SOLUS PM tiers to gSSURGO map unit components via 119 unique *pmkind* attributes
- Assigned default values of "1" to parent material order when NULL to extend usefulness of SSURGO source
- Assembled map unit majority parent material order and kind based on representative component percentage
- Mapped SOLUS tier 1 result using gSSURGO MapUnitRaster_30m map layer for Conterminous US (CONUS) Fig. 1

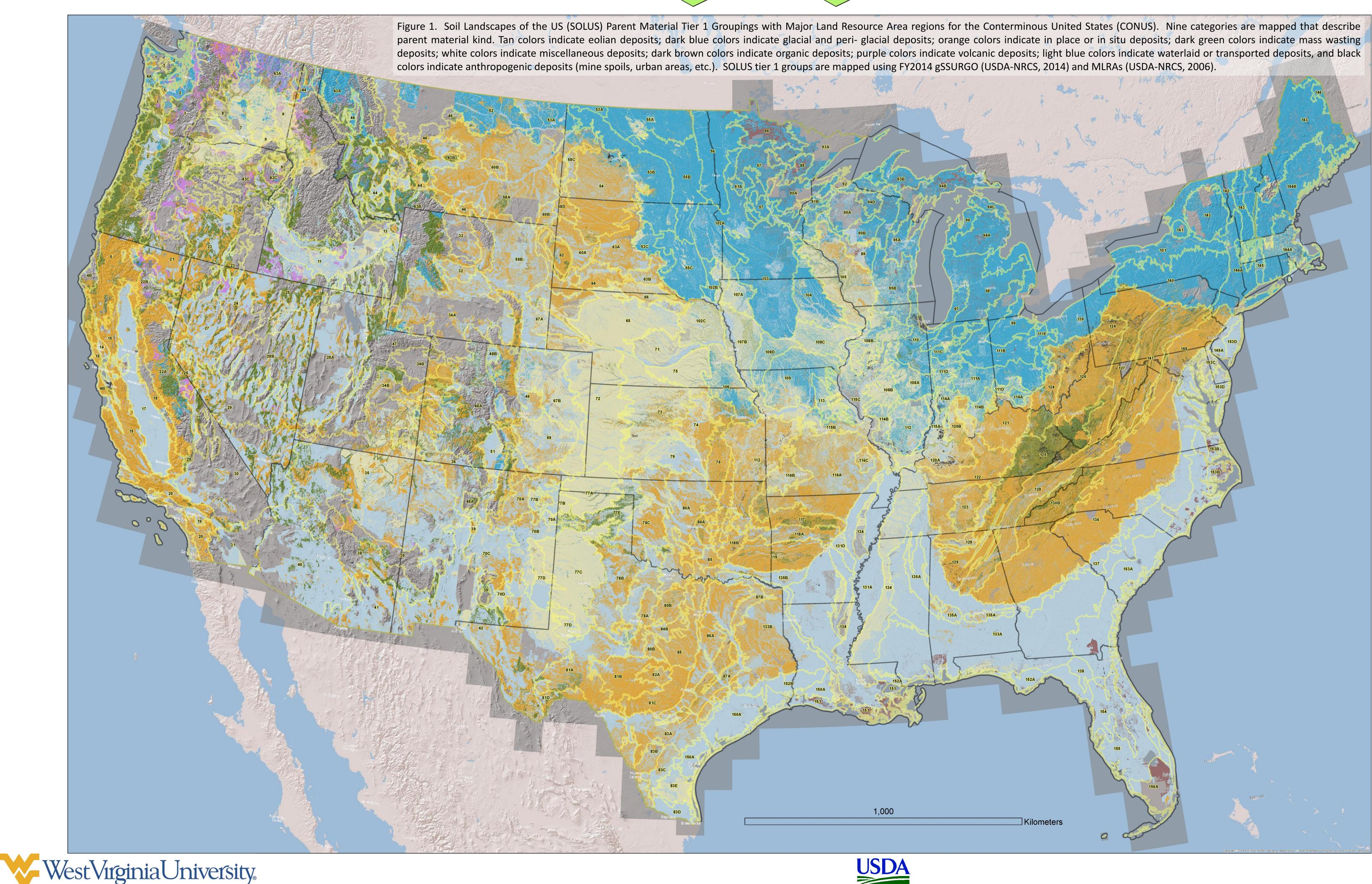
Field Book PM Groups

Results









- SOLUS FIEL

- material concepts

Figure 3. Parent Material Groupings in Field Guide for Describing Soils plus SSURGO and gSSURGO MapUnitRaster_30m map layer used as starting point for SOLUS Parent Material Tier (Shoeneberger et al. 2012) Development. Example given for Glacial & Periglacial Deposits (SOLUS tier 1), Till (SOLUS tier 2), Ablation Till (SOLUS tier 3), and Clayey Wisconsin Till (SOLUS tier 5). Note SOLUS tier 4 is not used in this case.




 Compare resulting map layer using Major Land Resource Areas (2006) geographic concepts
Evaluate flexible 5th SOLUS tier for meeting local educator needs (derived using Isee+ parent material legend key) • Link SOLUS tiers 1-5 to Isee+ Web Mercator Tile Levels (web service cache layers) to geospatially contextualize parent

• Test and evaluate SOLUS parent material hierarchy as web map services in Isee+ research project • Review and update existing SSURGO parent material geographic and attribute concepts

> Figure 4. Web Mercator tile levels (0-19) associated with SOLUS parent material tier levels (1-6). SOLUS tier 1 = t level 8 (1:4,622,324 map scale), SOLUS tier 2 = tile level 9 (1:2,311,162 map scale, SOLUS tier 3 = tile level (1:288,895 map scale), SOLUS tier 4 = tile level 14 (1:36,112 map scale), and SOLUS tier 5 = tile level 5 (1:18,05 Web Mercator tile caching enables fast viewing of multiple resolution map layers via web map services.

Soil Parent Materi SOLUS tier 1



Acknowledgements

This material is based upon work supported by the Cooperative State Research, Education, and Extensio Service, U.S. Department of Agricultur under Award No. 2013-70003-20924 Any opinions, findings, conclusions, or recommendations expressed in this publication are those of the author(s) do not necessarily reflect the view of t U.S. Department of Agriculture

References

United States Department of Agriculture Natural Resources Conservation Service. 2006. Land Resource Regions and Major Land Resource Areas of the United States, the Caribbean, and the Pacific Basin. U.S. Department of Agriculture Handbook 296.

Soil Survey Staff. Gridded Soil Survey Geographic (gSSURGO) Database for the Conterminous United States. United States Department of Agriculture, Natural **Resources Conservation Service. Available** online at http://datagateway.nrcs.usda.gov/.

Schoeneberger, P.J., D.A. Wysocki, E.C. Benham, and Soil Survey Staff. 2012. Field book for describing and sampling soils, Version 3.0. Natural Resources **Conservation Service**, National Soil Survey



Center, Lincoln, NE.





Next Steps

Ct SOLUS PM (1-5)	Tiers	Web Mercator Tile Levels (0-19)
1		0 1 2 3 4
tile 11 56).		5
ials 1 2		6 7 8 9
nic)		
posits 3		10 11
nsported)		12 13 14
5 solidated; ement)	Isee+	15 16 17 18 19
Deposits		
re,	Calin Calin Ballarolit Ballarolit Calin Calin Calin Calin Calin Calin Calin Calin Calin Calin Calin Calin Calin Calin Calin Calin Calin Calin Calin Calin Calin Calin Calin Calin Calin Calin Calin Calin Calin Calin Calin Calin Calin Calin Calin Calin Calin Calin Calin Calin Calin Calin Calin Calin Calin Calin Calin Calin Calin Calin Calin Calin Calin Calin Calin Calin Calin Calin Calin Calin Calin Calin Calin Calin Calin Calin Calin Calin Calin Calin Calin Calin Calin Calin Calin Calin Calin Calin Calin Calin Calin Calin Calin Calin Calin Calin Calin Calin Calin Calin Calin Calin Calin Calin Calin Calin Calin Calin Calin Calin Calin Calin Calin Calin Calin Calin Calin Calin Calin Calin Calin Calin Calin Calin Calin Calin Calin Calin Calin Calin Calin Calin Calin Calin Calin Calin Calin Calin Calin Calin Calin Calin Calin Calin Calin Calin Calin Calin Calin Calin Calin Calin Calin Calin Calin Calin Calin Calin Calin Calin Calin Calin Calin Calin Calin Calin Calin Calin Calin Calin Calin Calin Calin Calin Calin Calin Calin Calin Calin Calin Calin Calin Calin Calin Calin Calin Calin Calin Calin Calin Calin Calin Calin Calin Calin Calin Calin Calin Calin Calin Calin Calin Calin Calin Calin Calin Calin Calin Calin Calin Calin Calin Calin Calin Calin Calin Calin Calin Calin Calin Calin Calin Calin Calin Calin Calin Calin Calin Calin Calin Calin Calin Calin Calin Calin Calin Calin Calin Calin Calin Calin Calin Calin Calin Calin Calin Calin Calin Calin Calin Calin Calin Calin Calin Calin Calin Calin Calin Calin Calin Calin Calin Calin Calin Calin Calin Calin Calin Calin Calin Calin Calin Calin Calin Calin Calin Calin Calin Calin Calin Calin Calin Calin Calin Calin Calin Calin Calin Calin Calin Calin Calin Calin Calin Calin Calin Calin Calin Calin Calin Calin Calin Calin Calin Calin Calin Calin Calin Calin Calin Calin Calin Calin Calin Calin Calin Calin Calin Calin Calin Calin Calin Calin Calin Calin Calin Calin Calin Calin Calin Calin Calin Calin Calin Calin Calin Calin Calin Calin Calin Calin Calin Calin Calin Calin Ca	Norders And
and		
lands	re 5. Hand drawn scape block diagrai ommunicate soil r	ms were used

January 15, 2014 (FY2014 official release).

to communicate soil parent material and land form concepts. These concepts need to be updated and transferred to digital soil databases.



Figure 6. Students use Isee+ on mobile device to learn about soil landscape systems starting with soil parent material concepts.

