## Visualizing Texas Parent Materials

TEXAS A&M
U N I V E R S I T Y ®

Julieta Collazo, Jonathan Gross, Cristine L. S. Morgan Agrilife Research, Texas A&M University, College Station, TX



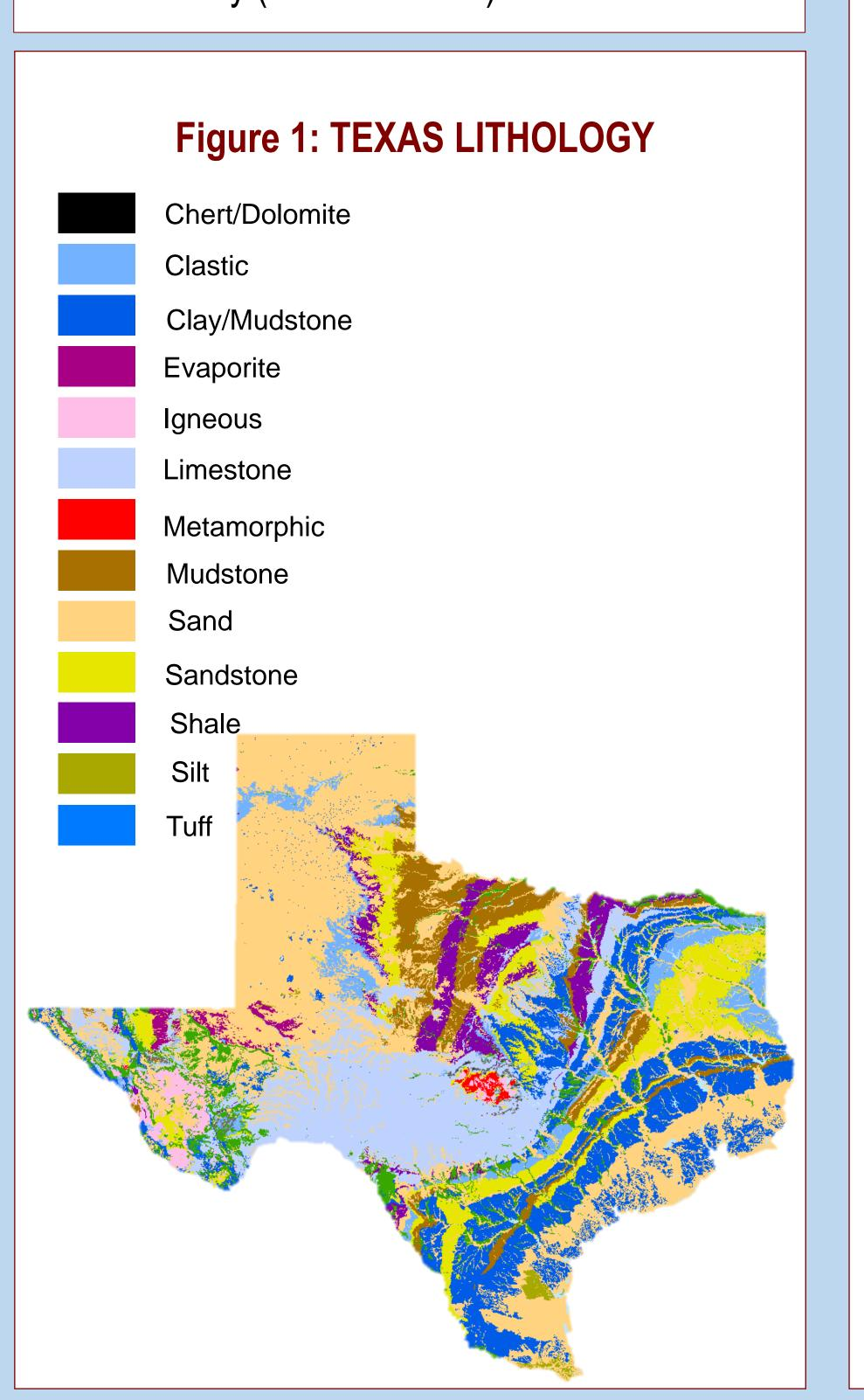
## INTRODUCTION

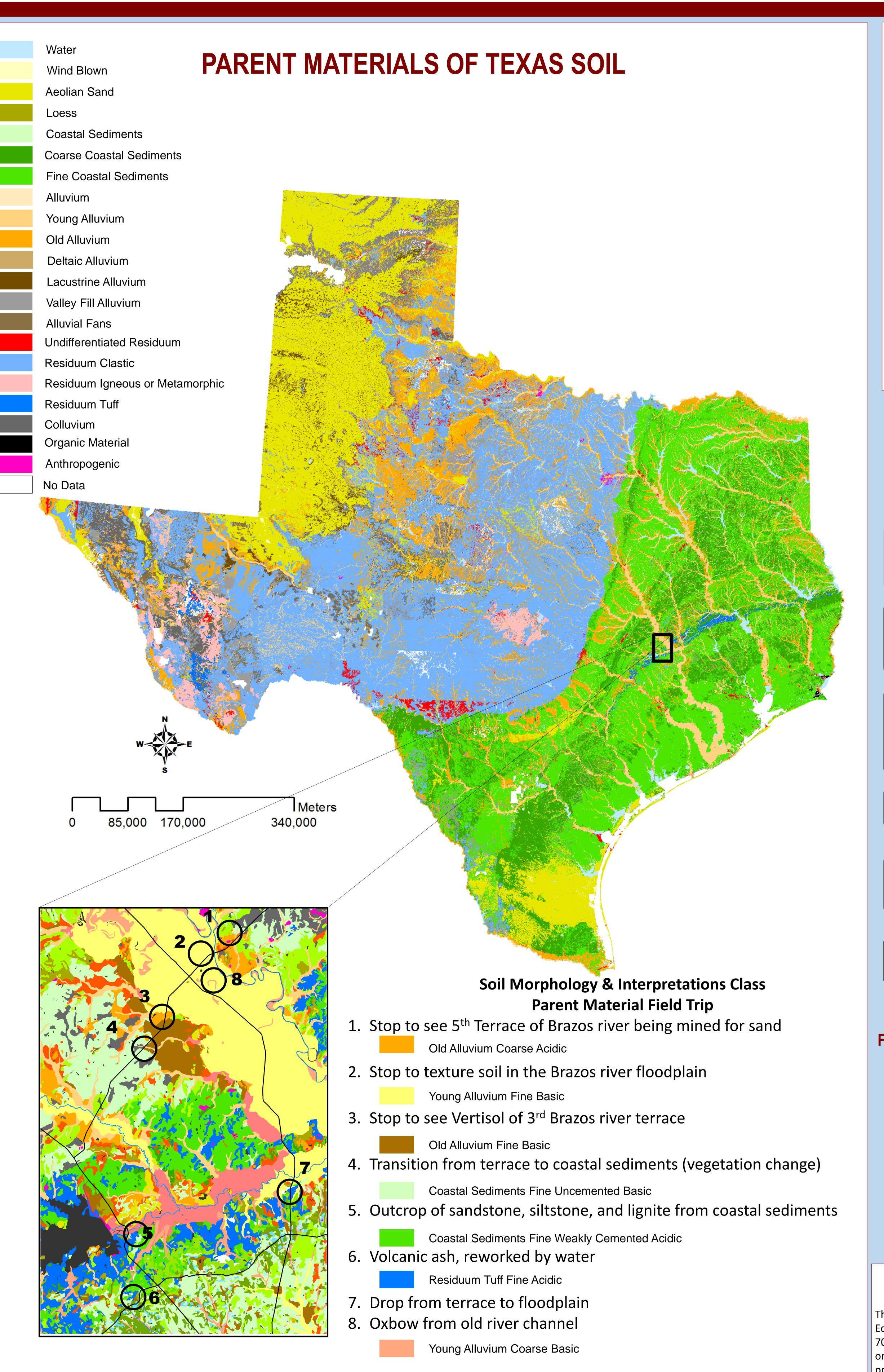
A soil parent material map for Texas was created to further the ISEE2 goal of better visualization for teaching soil science. Texas has a diverse depositional history which includes residuum, as well as water and wind transported materials (Fig. 1). The most difficultly was found in differentiating alluvial sediments in the Coastal Plains. While these materials were classified similarly by the United States Department of Agriculture, differentiation of the two processes is important for teaching purposes. Another problem that was encountered in the decision making process was delineating general categories that are instructive for land use decisions.

The *overall goal* of this project was to develop a decision tree to convert Official Series Descriptions (OSD) to parent materials, to aid teaching, as well as be congruent with neighboring states and the United States.

## **METHODS**

- Texas has 1553 OSDs, and a diverse range in depositional history (Fig. 1).
- Texas has 15 Major Land Resource Areas (MLRA) (Fig. 2).
- First order classification of each OSD was based on the MLRA and series site description (Figs. 2 & 3).
- Second order classification refined the source of material (Fig. 4).
- Lastly, grain size (coarse or fine) and the chemistry (basic or acidic) were classed out.





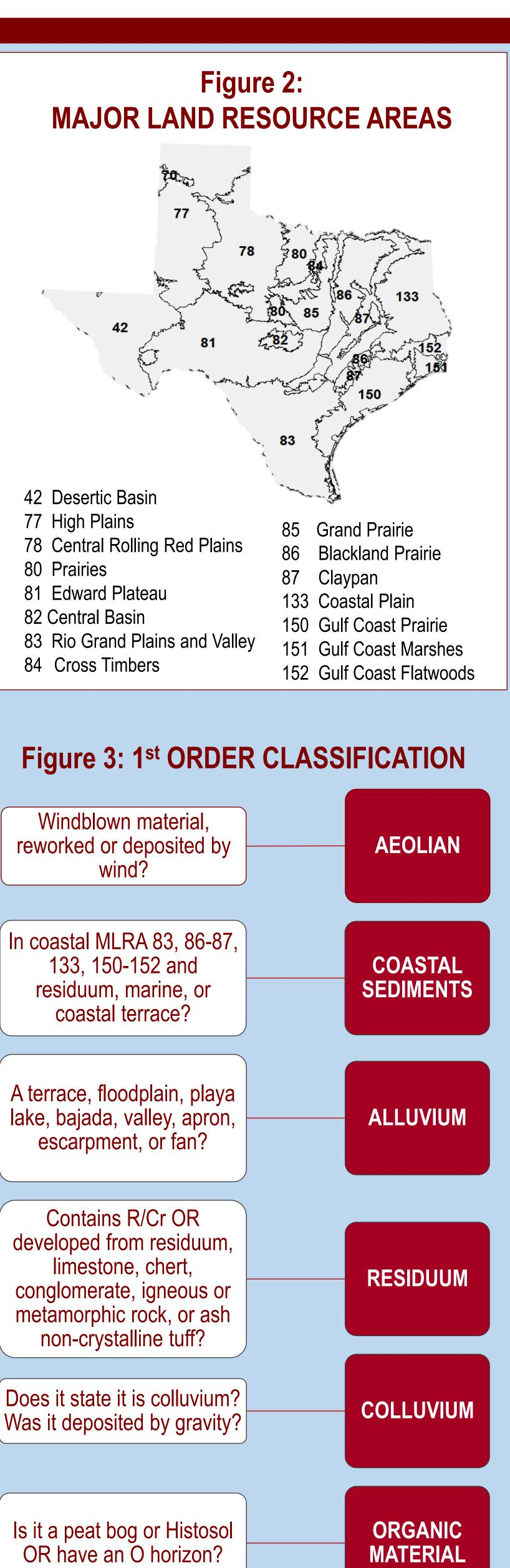


Figure 4: SECONDARY CLASSIFICATIONS

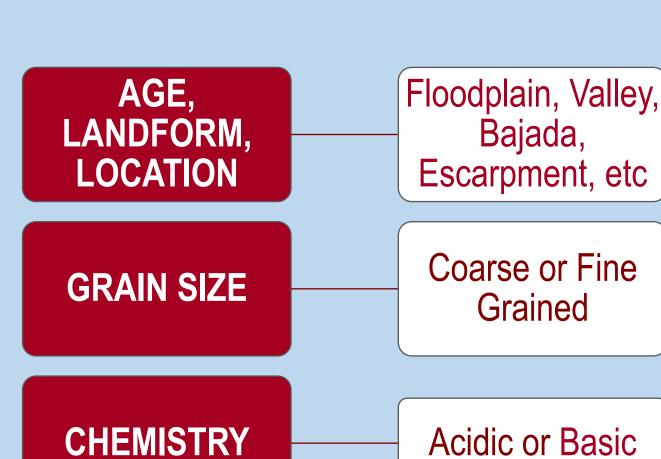
**ANTHROPRO** 

GENIC

Mining, urban land, levee

OR other man-made

feature?



## ACKNOWLEDGEMENTS

This project is funded by the Cooperative State Research, Education, and Extension Service, U.S.D.A. Award No. 2013-70003-20924. Special Thanks to Dr. C. Tom Hallmark for advice on setting up classifications and to Dr. Darrell G. Schulze for project leadership.